Latin America Physical and Political Features

Physical Features:


Atlantic Ocean Pacific Ocean Panama Canal Gulf of Mexico Caribbean Sea Amazon River Andes Mts Sierra Madre Mts Atacama Desert





U.S. Coastal Waters Affected by the Gulf Oil Spill



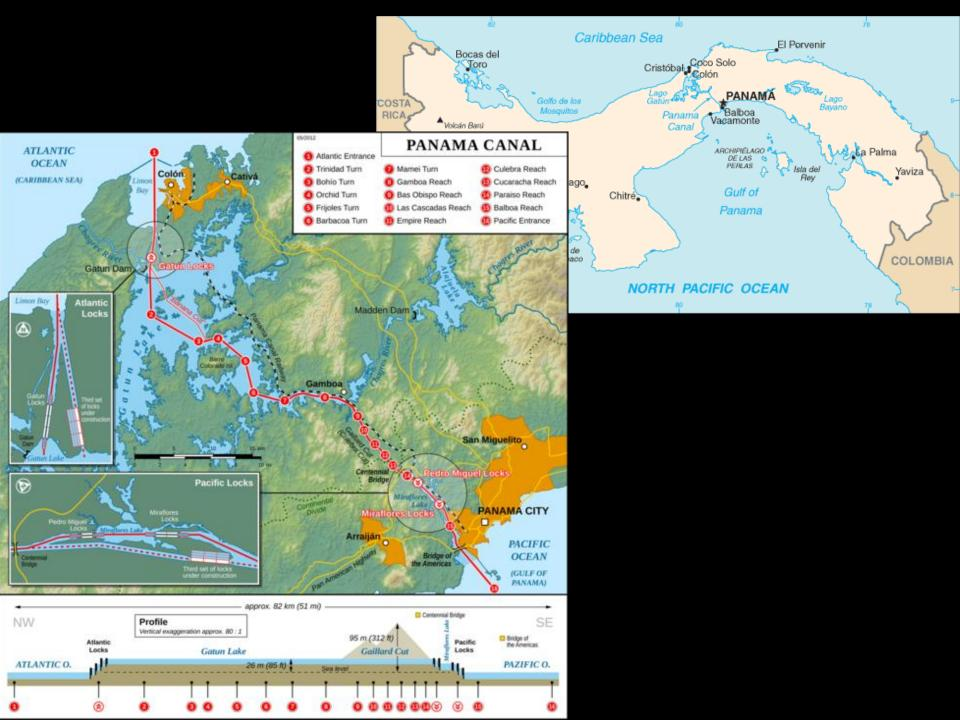


Caribbean Sea

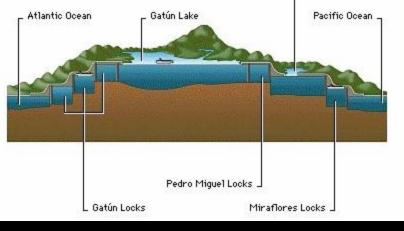


Panama Canal Amazon River











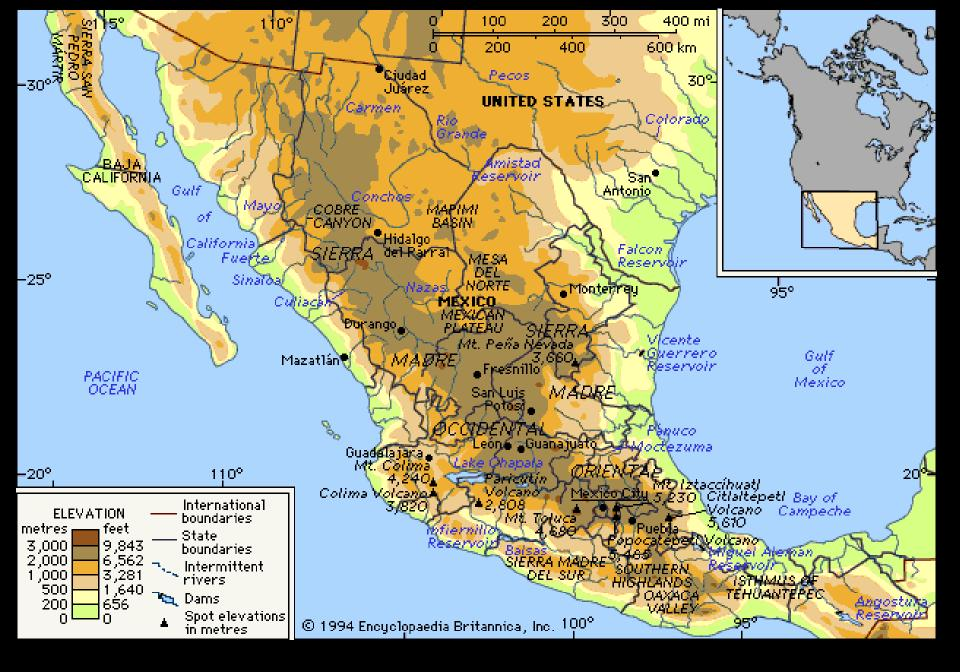






Sierra Madre Mountains







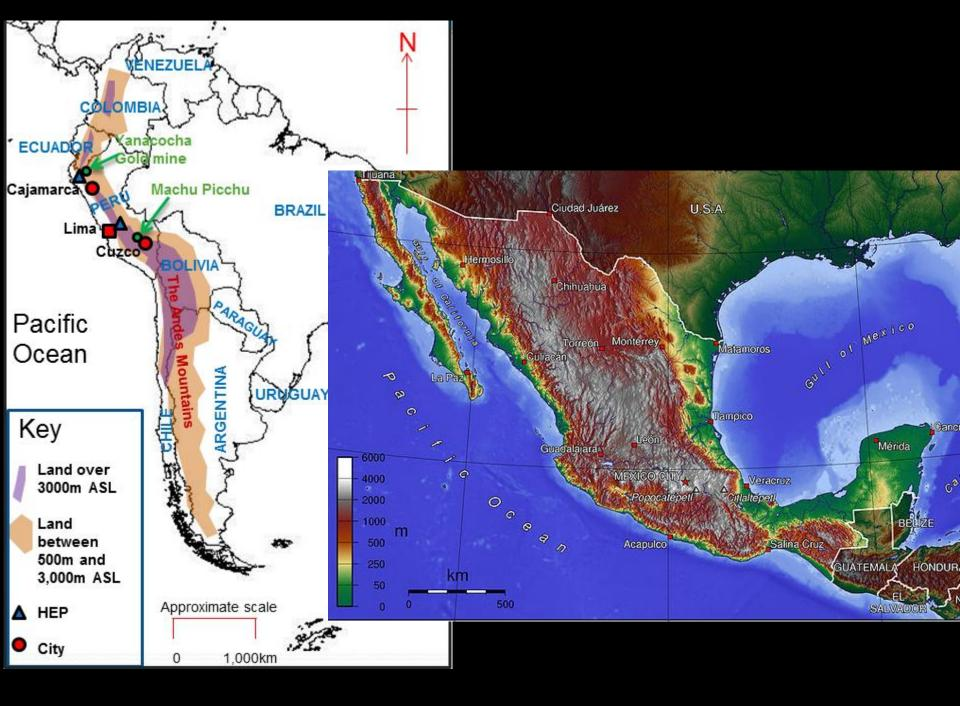
SOUTH AMERICA



Andes Mountains





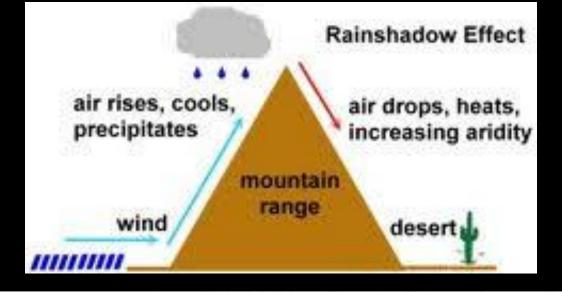




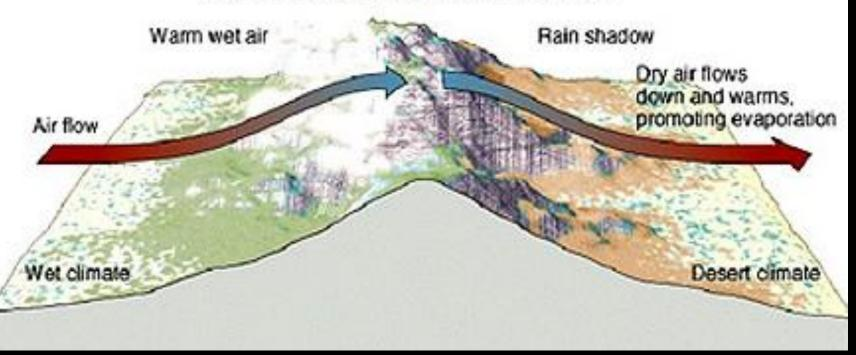
Some places in the Atacama Desert have not had rainfall for over 400 years.







As air is forced upward over the mountains, it cools, causing water vapor to condense and rain out



Political Features:

Bolivia Brazil Colombia Cuba Haiti Mexico Panama Venezuela





Bolivia - the poorest nation in South America



Colombia has coasts on both the Pacific and Caribbean.







Haiti and the Dominican Republic are both found on the island of Hispaniola. Haiti is one of the poorest countries in the world, though "poorest" can be defined in different ways.







